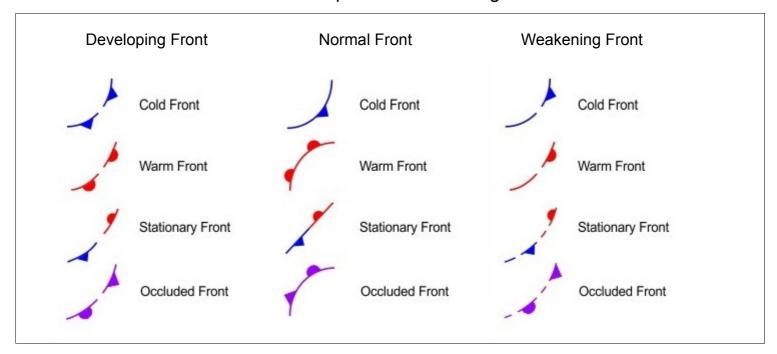
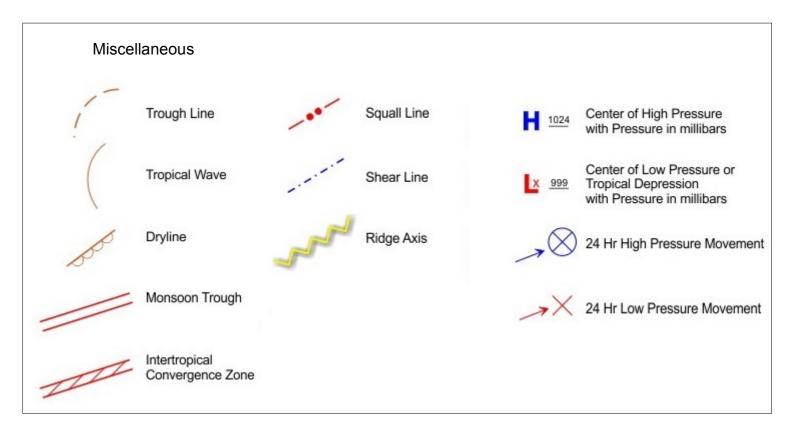

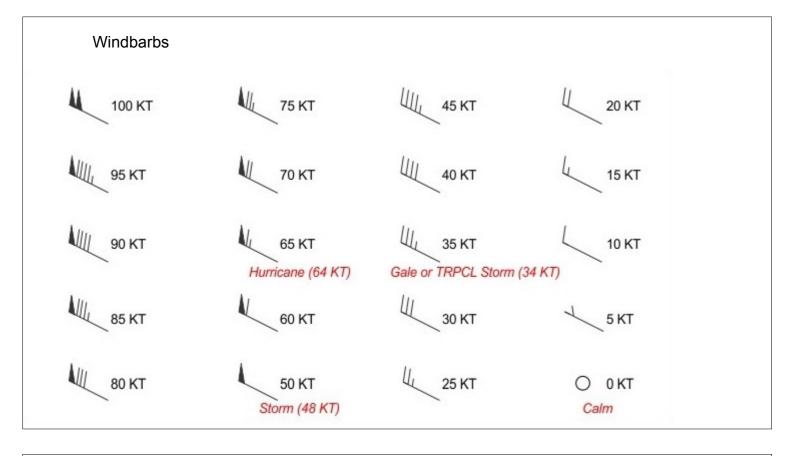
NOAA Graphical Products Legend







Text Abbreviations			Directional Windbarbs		
KT FT	Knots Feet	MOVG STNRY	Moving Stationary		35 kt Wind from the Southwest
NM MB G TRPCL	Nautical Miles Millibar Gusts Tropical	DSIPT INLD DVLPG INTSFYG	Dissipated Inland Developing Intensifying	<i>──</i>	15 kt Wind from the East
TC TD TS TYPH	Tropical Cyclone Tropical Depression Tropical Storm Typhoon	WKNG COMB RPDLY FRMG	Weakening Combined Rapidly Forming		75 kt Wind from the West
HURCN PRES LN TROF	Hurricane Pressure Line Trough	DCR INCR VT PROG	Decreasing Increasing Valid Time Prognosis		50 kt Wind from the Southeast
ITCZ	Intertropical Convergence		3		



Cloud Types	Areal Cloud Coverage (Eights)		Areal Thunderstorm Coverag (Percentage)	
CU Cumulus (Light Showers) ST Stratus (Low Clouds/fog) SC Stratocumulus (Mainly Fair) TCU Towering Cumulus (Moderate Showers) CB Cumulonimbus (Thunderstorms) AC Altocumulus (Middle Level) AS Altostratus (Middle Level) CI Cirrus (High Level) CS Cirrostratus (High Level)	CLR SCT BKN OVC	0 - 1/8 1/8 - 3/8 4/8 - 7/8 8/8	ISOLD FEW SCT NWRS	Widlely Separate <25% 25 - 50% >50%